Cataloguing and Presentation Tools for Old Maps and Map Series

Miloš Pacek
Petr Žabička
Moravian Library in Brno
www.mzk.cz



Moravian Library Map Collection

- > 22 000 maps
- ? atlases
- Moll's map collection

https://mapy.mzk.cz

http://digitalniknihovna.cz/mzk/



Moravian Library Map Collection

B.P.Moll's (1697-1780) map collection inspired us to:

- digitize and publish the collection at mapy.mzk.cz
- start cataloguing bounding box data
- facilitate jpeg2000 support in IIPImage
- adopt of jpeg2000 as a national standard for presentation and preservation of digitized images
- first versions of georeferencer being developed
- and much more...

SEARCH RESULTS

Continuations Plan deren Königl. Kriegs Unsernehmungen in Bayern

Palatinatus Super: Regiminis

= 1745-1750 Buna, Wilhelm C. 1:150 000

Bairische Landtafeln XXIIII. Darinne

1568 Apian, Philipp. 1531-1589 1:145 000

Bairische Landtafeln XXIIII. Darinne

1588 Anian Philipp 1531-1589 1-145 000 Bairische Landtafeln XXIIII. Darinne

das hochlöblich Furstenthumb

das hochlöblich Furstenthumb Palatinatu accurata descriptio

» 1716-1725 Riegel, Christoph, -1714

Schlacht bey Amberg am

1568 Aplan, Philipp. 1531-1589 1:145 000 Bairische Landtafeln XXIIII. Darinne

Moravian Library Map Collection



50% of visitors from www.OldMapsOnline.org

Nuremberg

Augsburg

Find a place

Budejovi

2 WHEN (select a time range) https://mapy.mzk.cz 3 WHAT or WHO (type text)

Moravian Library Map Collection

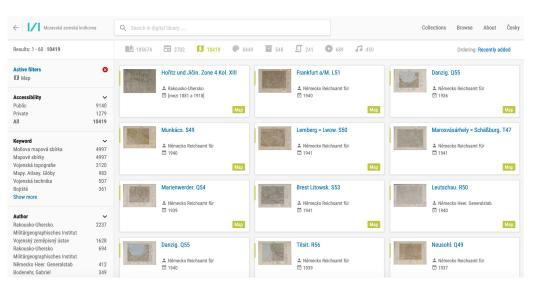
- Currently digitizing 1000 old maps/year
- Publishing in Kramerius digital library system through

http://digitalniknihovna.cz

• IIIF image &

presentation API available





StareMapy.cz georeferencing

- 18 Czech institutions working together
- Running since 03/2013
 - o 357,000 users,

10,000

5.000

2014

o 1.8 mil. pageviews

2015

Jméno	Skóre
Milada Jiraskova	403722
dedeon	207394
Jaroslav Lehečka	124780
michal.navara@centrum.cz	51659
jandrs	44351
Jannep	43290
charvat	25597
Elisvacl	24061
Ivan Birndt	21455
Honza Gemela	21333



2019

2018

Zbývající mapy

2016



2017

Cataloguing Tools Used in MZK

Bounding Box
 https://boundingbox.klokantech.com/

- Scale Calculator
 http://scale-calculator.mzk.cz/
- Mapserieshttp://mapseries.mzk.cz/

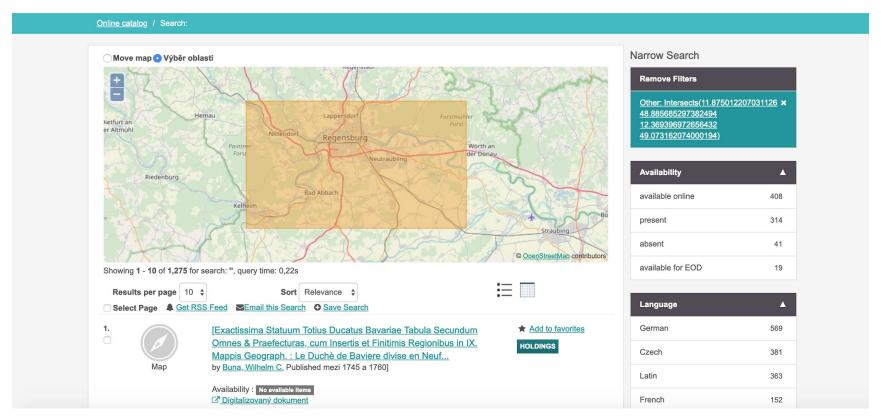
Geographical Search in Library Catalogue 1/1

- Cataloguing old maps bounding box metadata since 2005
- Newly published maps since 2011
- Bounding box data stored in Aleph in MARC field 034
- Indexed and searchable in Solr-based VuFind library catalogue

https://vufind.mzk.cz

Geographical Search in Library Catalogue 1/1





Bounding Box



 First version of bounding box tool developed in MZK, now using much improved Klokantech version

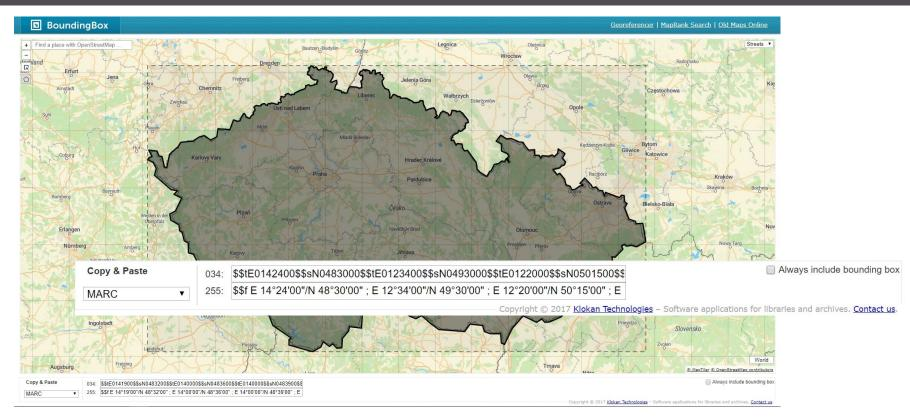
- coordinates defining the map field in MARC21:
 - bounding box 034 \$d,\$e,\$f,\$g and 255 \$c
 - polygons 034 \$t, \$s and 255 \$f

https://boundingbox.klokantech.com/



Bounding Box



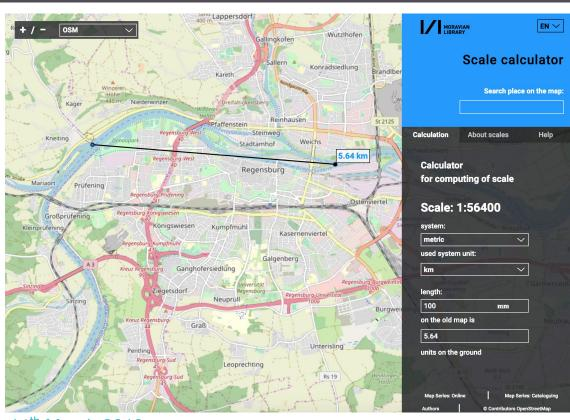


Maps in Libraries, Regensburg, 13th - 14th March 2019


Scale Calculator

- computes scale value for maps with graphical scale or without scale
- converter of older units (from 18th and 19th century)

MARC 21 034 \$b a 255 \$a



Scale Calculator - Graphical Scale



http://scale-calculator.mzk.cz/



https://github.com/moravianlibrary/scale-calculator

Maps in Libraries, Regensburg, 13th - 14th March 2019



Map Series

- group of maps having the same scale and cartographic specifications (map published over several sheets)
- updated sheets exist in many editions
- bibliographic records differ only in some key metadata

- there are many similarities between records of different sheets of

one map serie



MapSeries Tool

- tool for cataloguing and presentation of map series
 - admin view (preparing of map layout and metadata) create or import a shapefile, create a template
 - cataloger view (record creation MARC21)

http://mapseries.mzk.cz/catalog/

presentation view (choosing map series, map sheet and edition)

http://mapseries.mzk.cz/

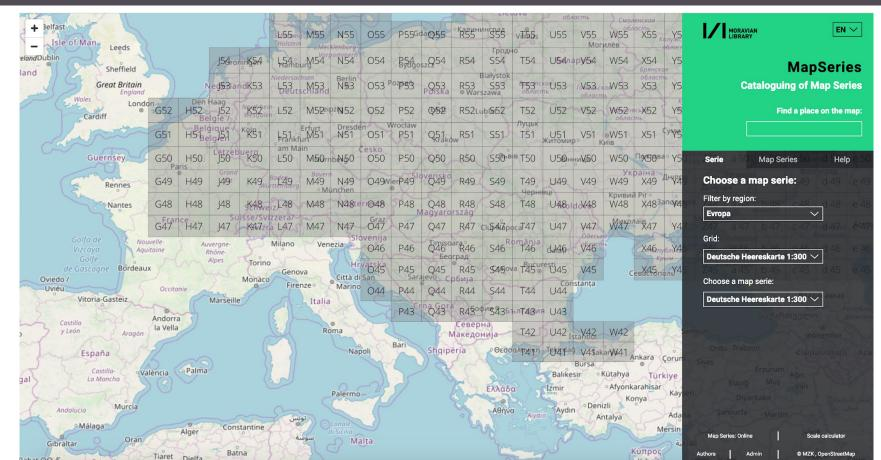
MapSeries - Admin interface



table		template con	ifig									
Spec	ciální znaky										Přepni na mapu	Potvrď změn
	SHEET	KOLONNE	TITLE	SCALE	N43	N80	N245A	N651	POZNAMKA	ZONE_KOL	ZONE_COL	ZONE_CSR
173	4156	XIV	Polička	75000	\$\$ae-xr\$\$be- xr-pa\$\$be-xr-vy	The state of the s	Polička und Ne ustadtl Polička Politschka. Poli čka	\$\$aPolička (Če sko : oblast)\$\$ 7ge130475 \$\$a Nové Město na Moravě (Česko : oblast)\$\$7ge1 30227		Zone 7 Kol. XIV	Zone 7 Col. XI V	7-XIV
174	4157	XV	Jevíčko	75000	\$\$ae-xr\$\$be- xr-pa	\$\$a913(437.31 4)\$\$2MRF	Jevíčko Gewits ch. Jevíčko Brü sau und Gewits ch	Contract to the second		Zone 7 Kol. XV	Zone 7 Col. XV	7-XV
175	4158	XVI	Olomouc	75000	\$\$ae-xr\$\$be- xr-ol	\$\$a913(437.32 5)\$\$2MRF	Olmütz Olomou c Olmütz (Olom ouc) Olmütz. Ol omouc			Zone 7 Kol. XVI	Zone 7 Col. XV	7-XVI
176	4159	XVII	Hranice	75000	\$\$ae-xr\$\$be- xr-ol	\$\$a913(437.32 5)\$\$2MRF	Weisskirchen in Mähren Hranic e Mährisch-Wei szkirchen (Hran ice) Mährisch- Weiszkirchen. Hranice	erov, Česko: o blast)\$\$7ge134		Zone 7 Kol. XVI	Zone 7 Col. XV	7-XVII
77	4160	XVIII	Nový Jičín	75000	\$\$ae-xr\$\$be-	\$\$a913(437.32	Neutitschein N	\$\$aNový Jičín (Zone 7 Kol. XVI	Zone 7 Col. XV	7-XVIII

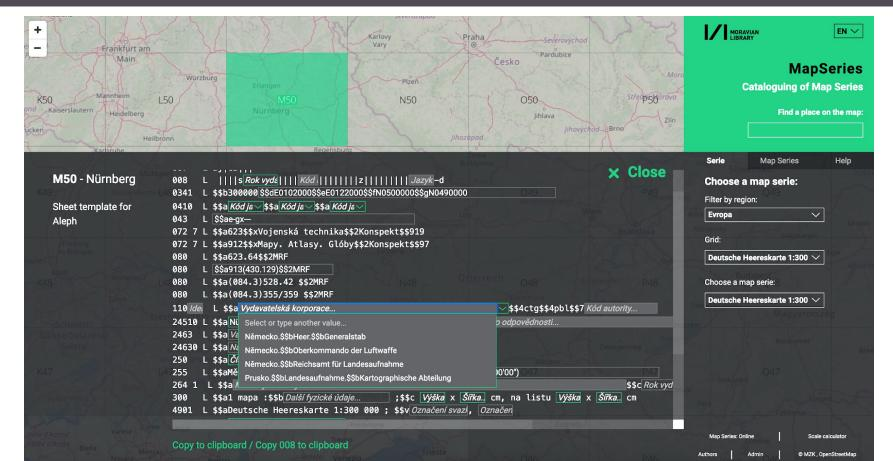
Maps in Libraries, Regensburg, 13th - 14th March 2019

MapSeries - Cataloguing



MapSeries - Cataloguing





MapSeries - Presentation View



About map series online

The MapSeries tool provides visual search in large series of map sheets with a common layout. The tool covers both national map series as well as numerous specialized derived maps. After selecting the appropriate map series, a layout of map sheets available in one or more editions is displayed. Subsequent sheet selection will allow you to study individual scanned map sheets or order them from a library catalog. Please note that online access to some of the map sheets is limited by copyright restrictions.

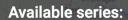
MapSeries is being developed by the Moravian Library in Brno with the help of the Geographical Institute of the Faculty of Science. Contact us at mapy@mzk.cz.





Map Series Map series online

Search place on the map:



By clicking on a serie you will be forwarded to map sheet selection



Spezialkarte der österreichungarischen Monarchie im Maße 1:75 000



Generální mapa Československé republiky 1:200 000



Speciální mapa Československé republiky v měřítku 1:75 000



General-Karte von Mittel-Europa im Masse 1:200 000







Speciální mapa Protektorátu Čechy a Morava v měřítku 1:75 000

List Map Series Choose serie:

- Spezialkarte der österreichungarischen Monarchie im Maße 1:75 000
- Generální mapa Československé republiky 1:200 000
- Speciální mapa Československé republiky v měřítku 1:75 000
- General-Karte von Mittel-Europa im Masse 1:200 000
- Generální mapa Protektorátu

 Čechy a Morava 1:200 000
- Generální úpatnicová mapa

 Československé republiky 1:200 000
- General-Karte von Mittel-Europa im Masse 1:200 000

Map Series: Cataloguing

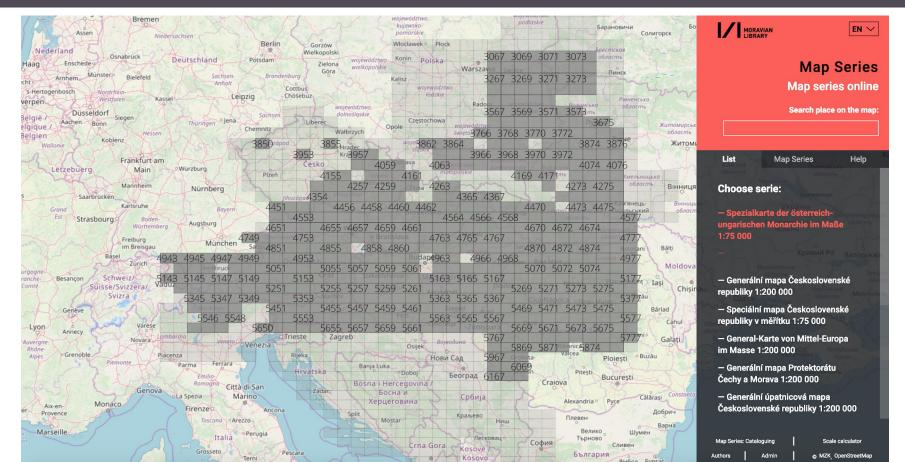
Authors

Scale calculator

MZK OpenStreetMap

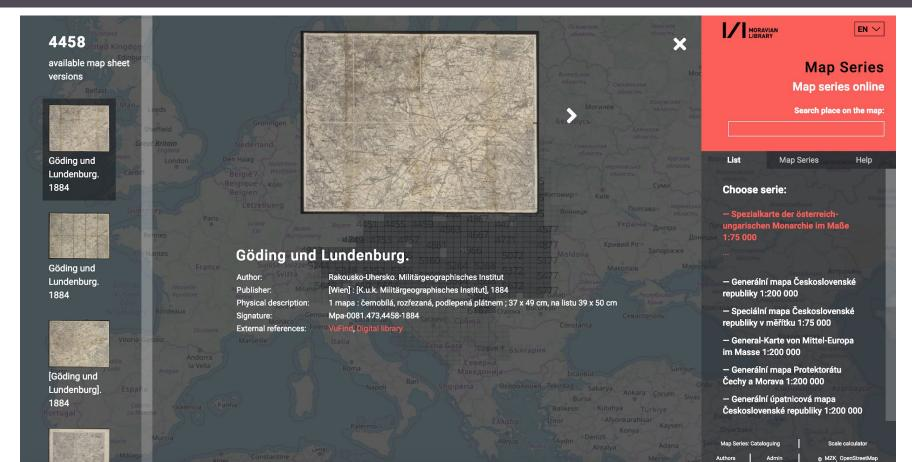
MapSeries - Presentation View





MapSeries - Presentation View





MapSeries Tool

Source code:

https://github.com/moravianlibrary/mapseries

Template and shapefile repository:

https://github.com/moravianlibrary/mapseries-data

Aleph Clipboard:

- watches windows clipboard for MARC data and changes their type indicator from text to a type recognized by Aleph
- https://github.com/moravianlibrary/AlephClipboard

MapSeries Tool

Future work (?):

- templates are currently language/country dependent
- improve sheet layout display
- georeferencing extension
- presentation view improvement

Thank you

Miloš Pacek Milos.Pacek@mzk.cz

Petr Žabička

Petr.Zabicka@mzk.cz

Moravian Library in Brno www.mzk.cz